# Developing an 'integrated' approach to understanding the effects of climate change and other environmental alterations at a flyway level.

<sup>1</sup>O'Connell, M.J., <sup>2</sup>Huiskes, A.H.L., <sup>3</sup>Loonen, M.L., <sup>4</sup>Madsen, J., <sup>5</sup>Klaassen, M., & <sup>6</sup>Rounsevell, M.

<sup>1</sup>Wildfowl & Wetlands Trust, Slimbridge, UK.
 <sup>2</sup>Netherlands Institute of Ecology, Yerseke, The Netherlands.
 <sup>3</sup>University of Groningen, Groningen, The Netherlands.
 <sup>4</sup>National Environmental Research Institute, Roskilde, Denmark.
 <sup>5</sup>Netherlands Institute of Ecology, Maarssen, The Netherlands.
 <sup>6</sup>Université Catholique de Louvain, Louvain-la-Neuve, Belgium.

#### INTRODUCTION

# **Changes to European landscapes**

Socio-economic, agricultural and demographic changes have imposed modifications on the European landscape to such a degree, that habitats over most of the region have been altered in some way, degraded, or removed entirely. Although many of these changes have resulted in negative impacts for European fauna and flora, some species have benefited, and indeed increased their distribution and abundance to a point where they come into 'conflict' with human interests (Patterson 1991; Cope *et al.* 2003). In addition to the direct impacts of change on different elements of the European landscape, human activities involving the burning of fossil fuels during the last two hundred years have now altered climate and weather patterns beyond pre-industrial 'background' levels (Jones *et al.* 1998; Huang *et al.* 2000; IPCC 2001; Jones & Mann 2004). Many of these environmental alterations have not been in the form of large 'step' changes, but have often been slow, insidious, ongoing, patchy, and spread over wide spatial extents. These characteristics complicate efforts to detect and measure the changes as they happen, and to predict future patterns of change. They also make it difficult for appropriate authorities to develop strategies to halt and reverse the impacts of such change (O'Connell & Yallop 2002; Caro *et al.* 2004).

# Changes to European migratory goose populations

The relatively large size and aggregative behaviour of geese, coupled with a large number of skilled volunteer observers across Europe, has made it possible to measure general changes in goose populations, i.e. overall abundance, distribution, and use of key sites (for a review, see Madsen et al. 1999). Long-term and large scale capture-recapture efforts (e.g. ringing) have also produced data that can be used to model the trajectory of goose populations by analysing the demographic factors of survival, fecundity, dispersal and recruitment (e.g. Alisaiskas 2002; Cope et al. 2003; Frederiksen et al. 2004). However, quantifying general changes in goose abundance and knowing their population trajectory does not necessarily provide an understanding of the causes of the changes in measured demographic parameters, or facilitate the development of holistic approaches to conservation strategies (i.e. those encompassing the widest possible gamut of biotic, abiotic and human factors that operate at an ecosystem or landscape level).

#### Holistic research: the 'ecosystem approach'

The term 'ecosystem' came to prominence in the 1930s, but had been in use as a general concept since the 1860s (Botkin 1990). The view of populations connected through interactions with their proximate biotic and abiotic environment, developed into a paradigm where ecological groupings were viewed within reasonably closed and self-regulating systems. Ecologists later expanded these ideas within a framework of 'systems analysis' which provided a methodology to understand very complex systems and feedback loops (Odum 1953). However, the 'ecosystem approach' (Hartig *et al.* 1998; Wang 204) has a number of conceptual problems. O'Neill (2001) highlighted three key issues: (1) the selection of elements to be included within a named ecosystem is often subjective and based on *a priori* knowledge, (2) ecosystem research foci are often selected subjectively and based on favoured or 'easy target' ecosystem elements, and (3) human activities are invariably seen merely as 'external' disturbances to ecosystems.

In relation to ecosystem management, a further critical assessment was made by O'Connell (2003) who identified five assumptions underlying actions to protect and sustainably manage ecosystems:

- 1. There is adequate inventory and monitoring to provide appropriate information for action.
- 2. That change in the ecosystem can first be detected and then measured.
- 3. That it is possible to identify the underlying causes of change.
- 4. There is the ability to predict the likely consequences of change in all parts of a system.
- 5. There is knowledge of remedial action to halt or reverse the detected and measured change.

In most cases, these assumptions will not be met, and there is a great deal of fundamental research needed to address this situation.

# The 'flyway' concept

Migratory birds also raise additional difficulties for the ecosystem approach. Migration results in species moving between and within a variety of 'systems', and this presents problems when trying to understand the full range of their environmental interactions and population drivers. To address some of these problems, the idea of avian 'flyways' was developed. Conceptually, a flyway can be thought of as possessing ecosystem-like qualities (i.e. many interacting biotic and abiotic elements interacting within a relatively closed and self-sustaining system). But for practical applications a flyway can also be defined simply as the network of sites (and routes) required to fulfil the annual life cycle of individuals within a migratory population. As well as providing a useful research framework for migratory species, the flyway concept also facilitates transboundary conservation measures and monitoring (Boere 2003).

# Integrated flyway studies

An increasing number of migratory bird studies are being been made at conceptual level of flyways i.e. they consider life-history events at the breeding, non-breeding and migration sites (Francis *et al.* 1992; Hoffman *et al.* 2002; Hotker *et al.* 2002; Malcolm & ReVelle 2002; Otis 2004). However, although covering appropriate spatial scales, many of these studies still focus on only one or a small number of life history factors occurring at this scale e.g. survival, habitat requirements, hunting levels, phenology, *etc.* Data limitations and research costs mean that few studies have been able to take a more holistic 'whole system' approach *integrating* the large number of different biotic and abiotic elements impacting both species and landscapes within a flyway. The potential benefit of an integrated approach is to go beyond quantitative description, and to generate an *understanding* of the relative importance of different processes within a flyway system and how these *interact* at different spatial and temporal scales. In turn, this provides a means to forecast the likely impacts of change on individual system elements, and explore system responses under a combination of different environmental change scenarios. The central components of a framework for flyway level research is shown in **Figure 1**.

# COMPONENTS OF ARCTIC BREEDING GOOSE FLYWAYS

Eight species of geese breed on arctic tundra habitats in the European Arctic (mostly beyond 65°N) and migrate to wintering grounds in climatically temperate zones (generally between 40°N and 60°N). The study described in this paper refers to a northern hemisphere flyway where two goose populations utilise tundra systems on the Svalbard archipelago for breeding and then migrate (via a number of stopover sites) to wintering areas on estuarine and agricultural habitats in north-western Europe. The two goose populations (described in detail below) have very different breeding site requirements and feeding ecology, and have spatially separated wintering areas.

# Structural and functional characteristics of tundra

Globally, tundra habitats cover approximately 9% of the world's surface (Clausen 1996), with Arctic tundra occupying a circumpolar area of nearly six million km². The word tundra is derived from the Sami word tunturia, meaning treeless plain, and these habitats are characterised by low biotic diversity, short and simple vegetation structure, and shallow root systems. Many of the 1700 species of plants recorded in the Arctic region can photosynthesise at low temperatures and light intensities, and most are wind adapted and robust to soil perturbation (Epstein 2004). Tundra soils are generally thin, generated slowly, seasonally thawed, and lie on a layer of permanently frozen subsoil (permafrost) consisting mostly of gravel and finer material. This vertical profile results in poor drainage, and where water saturates the upper surface, bogs and ponds are often present. Rainfall varies considerably within the Arctic region, but average yearly precipitation (including melting snow) is often less than 25cm.

This combination of physical, chemical and climatic factors, result in environmental conditions where atmospheric carbon dioxide is sequestered by tundra habitats, which have been estimated to contain up to 30% of the world's soil carbon stocks (Gilmanov & Oechel 1995; Waelbroeck *et al.* 1997; McGuire *et al.* 2002). This makes tundra systems particularly important in terms of global carbon balance. Tundra plant communities which are grazed by geese are often dominated by graminoids and bryophytes. However, elevated temperatures and over-grazing by geese cause a shift towards increased graminoid and decreased bryophyte dominance, and result in warming and drying of the soil, faster nutrient cycling, and increased carbon efflux. Another key characteristic of tundra ecosystems is their low nutrient status, particularly in relation to nitrogen. Increases in the rate of nutrient cycling may result from both soil warming and grazing. This is known to alter species composition and increase productivity of both terrestrial and aquatic tundra communities. In addition, increased nitrogen availability decreases the carbon:nitrogen ratio of plant tissue, thus increasing the rate at which it will decompose and hence the carbon efflux from the system (Fahnstock *et al.* 1999; Brooks *et al.* 2005). The responses of habitats to elevated temperatures can be characterised by

their sensitivity, adaptability and vulnerability. 'Sensitivity' defines the thresholds of climate change that result in altered composition, structure, and functioning of an ecosystem. 'Adaptability' is the degree to which systems can adjust in response to altered environmental conditions. 'Vulnerability' defines the extent to which climate change may damage or harm a system i.e. is related to both sensitivity and adaptability. Empirical evidence suggest that Tundra habitats are show high sensitivity, low adaptability and high vulnerability (Forbes et al. 2001; Chapin et al. 2004).

#### Svalbard tundra

First discovered by the Norwegians in the 12th century, the Svalbard archipelago (78 °30'N, 18 °00'E) consists of nine main islands with an area of just over 62,000km². The islands served as an international whaling base during the 17th and 18th centuries, but today mining activities are the main focus, with a small proportion of the human population (currently c.2,500) involved in long-term biological and geological research programmes. The islands are mountainous (up to 1700m) with glaciers and snowfields covering more than 60% of the land surface in high summer and 100% in winter. The relatively milder western areas comprise a large number of steep sided fjords with tundra habitats in the lower drainage basins and river beds.

#### Arctic climates and climate change

The arctic experiences both polar maritime (i.e. influenced by oceanic factors) and continental (i.e. influenced by terrestrial land masses) climates. Weather patterns are characterised by high spatial variability, and although the region receives a large amount of solar energy in summer, the high reflectivity (albedo) of snow and ice surfaces keeps absorption of solar energy low. Heat gained during long summer days can therefore be relatively small. Maritime climate conditions prevail in coastal Alaska, Iceland, northern Norway and adjoining parts of Russia. Winters are often cold and stormy, summers are cloudy but mild with a mean temperature of about 10 degrees Celsius. Annual precipitation is generally between 60cm and 125cm, and normally at least six months of snow cover. At lower latitudes, 'continental' climates result in much more severe winters, although precipitation is lower. Permanently frozen ground (Permafrost) is wide-spread and in summer, only the top one to two meters of ground thaws. This results in a poorly drained 'active layer' that often remains waterlogged and on which Tundra habitats can develop.

Since the end of the nineteenth century, the average temperature of the earth's surface has risen by 0.6 degrees Celsius, and sea levels have risen by between 10cm and 20cm. By 2100 temperatures are predicted to increase further by between 1.4 and 5.8 degrees, with an additional sea level rise of 9 to 88 cm. The 1990s were the warmest decade of the last millennium, and 1998 the warmest year. Mean air temperatures in the Arctic have increased by about  $5^{\circ}$ C over the last 100 years, and the extent of sea ice has decreased by 14% since the 1970s. These increases represent larger changes than any century-long trend in the last ten thousand years (Weaver & Green 1998). By the year 2100, winter temperatures in many parts of the arctic are predicted to rise by 40% more than the global average change.

# Arctic migratory geese

The arctic region provides vast areas of relatively disturbance free wilderness in which animals can breed. There are plentiful food resources (although relatively limited in variety) and, at higher latitudes, up to 24 hours of daylight in which to feed offspring. Approximately 430 bird species breed in the Arctic (Zockler 1998), of which 130 are migratory waterbirds (Wetlands International 2002). There are 15 species of 'true' geese within the genera *Anser* and *Branta*, and 12 of these breed both in the Arctic and elsewhere, with 8 breeding exclusively in the Arctic region. Thirty four subspecies are represented in the region (with 24 exclusive to the Arctic), comprising 67 populations of which 50 breed in the Arctic. The latter group has been estimated to total more than 8 million individual, representing 67% of the total world population of the genera *Anser* and *Branta* (Madsen *et al.* 1996).

All Arctic breeding populations of geese migrate to lower latitudes during the non-breeding season. Many species migrate on a narrow geographical front, with fixed routes and a small number of stop-over sites at which the birds rest, socialise and replenish body fat reserves (Choudhury *et al.* 1996; Madsen *et al.* 2002; Prop *et al.* 2003). Traditionally, wintering birds made use of coastal and estuarine habitats, particularly coastal marshes. In these areas, a large number of birds have been hunted by humans, and by the middle of the twentieth century the population of many species had been reduced to levels that were a fraction of their previous 'natural' state (Madsen 1991; Pettifor *et al.* 2000). During the latter half of the century, changes in agricultural practices resulted in new, plentiful and seasonally reliable food sources for wintering geese (van Eerden et al. 1996; Therkildsen & Madsen 2000). This, coupled with improved legislative protection and positive site management regimes (e.g. refuge areas and cold weather hunting bans), resulted in a change in the fortunes of many goose populations, many of which are known to be increasing or stable (Wetlands International 2002).

# Svalbard geese

Geese breeding on the Svalbard archipelago are recognised as distinct 'populations' i.e. are groups that do not experience significant immigration or emigration (Wetlands International 2002). The Svalbard Barnacle Goose Branta leucopsis breeds colonially, mainly in the west of the archipelago. They often (but not exclusively) utilise steep rocky areas, and many colonies are on islands (Mitchell et al. 1998). Most of the population overwinters on the Scottish side of the Solway Firth in the UK, although changes have been occurring in the timing and spatial extent of the population's wintering distribution (breeding and wintering ranges for Svalbard geese are shown in Figure 2). It is likely that the population constituted as few as 300 individuals in 1948, and came close to extinction (Pettifor et al. 1998). As a result of conservation measures in the mid-1950s and a switch to feeding on agricultural habitats, there was a gradual increase in the population during the last half of the twentieth century. Remarkably, the population is currently estimated to be nearly 28,000 birds. Although density dependence in productivity and survival has been found on the breeding grounds, it does not appear to regulate the population as a whole. At present the population is growing (Figure 3a), presumably because birds are still colonising new breeding habitat (Black 1998; Trinder et al. 2005). There is no evidence that the population has reached the carrying capacity of either the summer or winter ranges. If breeding is being regulated by population density, then further increases in population size may be small. Aggregation into relatively confined breeding/wintering areas, makes this population vulnerable to stochastic events, such as adverse conditions on the breeding grounds, disease or adverse conditions during migration. The most sensitive demographic factor is adult survival (Tombre et al. 1998; Schmutz 1997) and Trinder et al. (2005) suggest that the loss of as few as 350 individuals annually produces a median equilibrium population at its current size of nearly 28,000, with the likelihood of long term population decline increasing markedly if additional annual losses exceeded 1000.

Svalbard Pink-footed Goose *Anser brachyrhynchus*. While Barnacle Geese are restricted to nesting on cliffs or islands offering protection from Arctic Foxes *Alopex lagopus*, Pink-footed Geese nest widespread in loose colonies on the open tundra, being capable of defending the nest from fox attacks. The species breeds in the western part of Svalbard, whereas in the eastern part, the summer season is too short to execute both nesting and brood-rearing. The population migrates via stop-over sites in Norway to wintering grounds in Denmark, The Netherlands and Belgium (**Figure 2**). The population increased from 12,000-20,000 to 40,000-50,000 from the mid-1960's until 2003 (**Figure 3b**). The rapid increase in the 1970's was probably due to improved survival caused by relaxation of winter shooting pressure (Ebbinge *et al.* 1984), but changes in winter food supplies towards agricultural crops may also have played a role in the more recent increase (Fox et al. 2005). Today, the species is still subject to hunting in Svalbard, Norway and Denmark, but hunting mortality does not seem to be a factor controlling population size (Madsen et al. 2002).

Although not included in the present study, Brent Geese also breed on Svalbard. Brents have a circumpolar breeding distribution with a range extending from Greenland to Svalbard and northern Russia, continuing through Alaska to the Canadian Arctic Archipelago. There are three sub-species: *B. b. hrota* occurs generally in the western Arctic (Canada to Svalbard and Franz Joseph Land), and two distinct populations of *B. b. hrota* breed in Canada, Greenland and Svalbard. The population on Svalbard (*Branta bernicla hrota*) currently numbers only about 5,000 individuals. It is probable that the population was previously around 50,000 individuals during the early twentieth century, but had declined to 2000 individuals by the 1970s (Scott & Rose 1996), with a more recent recovery to about 6600 (Denny *et al.* 2004). This decline, in common with other Brent Goose populations, has been attributed to a disease related die-off due in their favoured food resource (eel grass), combined with shooting and disturbance. Despite currently being protected throughout its range, the Svalbard Light-bellied Brent Goose population remains depressed and one of the most vulnerable goose populations in the world. Suggested explanations for this slow recovery include competition with the expanding Barnacle Goose *Branta leucopsis* population on Svalbard, and predation there by Polar Bears *Ursus maritimus* and Arctic Foxes *Alopex lagopus* (Madsen *et al.* 1989, 1992).

#### Herbivory by geese

Grazing by geese and other herbivores can have a large effect on tundra systems (Cooch *et al.* 191; Jano *et al.* 1998). The selective removal of biomass can alter vegetation composition, and the amount and quality of litter produced. Goose grazing can also alter the nitrogen cycle (when goose droppings function as a source of nitrogen) and hence increase the productivity of their forage. It is clear that increases in the populations of geese grazing on tundra will have implications for the carbon and nitrogen balance of the system. Geese have also direct and indirect effects on arctic freshwater ecosystems, by altering nitrogen and phosphorous regimes in lakes and ponds. For very nutrient poor sites, faecal droppings provide a valuable input for the systems, while coastal ponds may be severely eutrophied by increased loading of nutrients. Nitrogen and phosphorous are key determinants of productivity, biodiversity, ecosystem processes and food-web dynamics in these freshwater systems (Antoniades *et al.* 2003; Graneli *et al.* 2004).

# Goose migration sites

Barnacle Geese spend approximately one month on their traditional spring staging areas in mid-Norway, Helgeland (Gullestad *et al.* 1984, Black *et al.* 1991, Prop & Black 1998). In recent years, the outer islands in Helgeland have been depopulated, and Barnacle Gee havese spread into new areas in the north and east (Black *et al.* 1991; Prop *et al.* 1998; Shimmings 1998). In these areas they feed on sown pastures and heavily managed and fertilised swards (Black *et al.* 1991). Today the geese therefore stage in either traditional maritime habitats (e.g. outer islands), or newly exploited agricultural habitats on inland islands. In recent years, barnacle geese also stage in northern Norway, Vesterålen (Shimmings 2003, Tombre *et al.* 2004). Here they overlap with Svalbard Pink-footed geese feeding mainly on farmland close to the coast. Most of the farmland is cultivated grassland used for sheep and cattle grazing and hay. Along the coastline, some areas of salt marsh and seashore vegetation remain, although most are overgrown through the lack of summer grazing by livestock.

The Svalbard population of Pink-footed Geese have spring-staging areas in mid Norway and Vesterålen in north Norway. Here the population aggregates during April and May, foraging on a combination of pastures and spring sown cereals (mid Norway only). In recent years, conflicts between farming interests and Pink-footed Geese have given rise to organised scaring of geese from pastures in Vesterålen, which has resulted in geese departing earlier to the breeding grounds without accumulating essential nutrient stores (Madsen 1995) which are a prerequisite for successful breeding as well as survival (J. Madsen & M. Klaassen, unpubl.). A spring migration dynamic model predicts that an abrupt intensification of the scaring campaign, which is currently being considered in both staging areas in Norway, will have dramatic population impacts due the scale of the campaign and the problem that geese will have limited posibilities to gain sufficient experience and, hence, adapt to the scaring regime (Klaassen et al. in press).

# Goose wintering grounds, land use and climate

Up to the 1960s, Europe was a net importer of many food items, and most agricultural production was achieved by low intensity, high labour methods. As agriculture mechanised and intensified during the immediate post-war period, and the European economy became more service-oriented, the proportion of the labour force working on the land dropped from more than 20% in the 1950s to 5% today. However, more than ten million Europeans still work in the agricultural sector and more than 40% of the land area is dedicated to food production. Agricultural intensification in Europe has been facilitated by the development of the Common Agricultural Policy (CAP) in the 1960s, which had the effect of favourably regulating internal and external agricultural markets. During the 1980s, the prohibitive costs associated with maintaining the CAP, and a number of trade disputes with other countries, prompted the EU to adopt a series of policy reforms in 1992. The 'MacSharry reforms' led to reductions in domestic intervention prices, the introduction of compensatory payments, and the implementation of compulsory land 'set aside' provisions (Patterson 1997; Matthews 1996; Dauberg 2003). These reforms were further developed and extended through Agenda 2000. The EU has recently expanded its area to include ten central and eastern European countries. Further CAP reforms are, therefore, necessary and are currently being developed and implemented.

These important changes in agricultural policy have been accompanied by the additional drivers of rapidly shifting consumer food preferences, and changes in crop phenology resulting from new 'cold hardy' plant varieties that can be winter sown (Commission Of The European Communities 2003). This dynamic and often radically changing system has meant huge changes in what is grown, where it is grown, how it is grown, and when it is grown. In the past, Svalbard geese have spent the winter months on a mixture of naturally occurring salt marsh (merse), and other coastal and estuarine habitats. Most Svalbard Barnacle geese spend the winter on the Scottish side of the Solway Firth, whilst Pink-footed geese winter principally in Denmark, The Netherlands and Belgium. Both populations now spend a considerable proportion of the winter feeding on agricultural fields, pastures and polders (Pink-footed Geese: Fox et al. 2005). This alteration in habitat preference has been a result of the geese exploiting new opportunities presented by changes in agricultural production methods and timing, as well as declines in the quality and extent of 'natural' habitats.

Several studies have now attempted to analyse future changes in land use and agriculture through the use of scenario development techniques (for a review see Alcamo *et al.*, in press). How human societies, technology and the climate will evolve in the future is simply unknown, and prediction of changes in these drivers is simply not possible. In the face of such large uncertainties, scenario development is an important research and decision support tool that can assist in the exploration of alternative futures. Scenarios of changes in the agriculture sector have now explored the role of socio-economic, policy, technology and climate change on future land use and agricultural production strategies (e.g. Alcamo *et al.*, in press; Abildtrup *et al.*, submitted; Ewert *et al.*, in press; Rounsevell *et al.*, in press). Whilst each scenario has its own particular assumptions and interpretations, a general trend from many scenarios is of declining agricultural land use areas. Some scenarios also suggest an increase in extensive land management practices either in combination with declining areas, or as an adaptation to the pressures that cause the area changes. Whilst such trends do not constitute a prediction they suggest very strongly that future agricultural landscapes will be very different from the present. One of the major areas of concern for goose population

dynamics is that grassland areas may decline significantly in some regions of Europe. This will result from continued technological development and the reduced demand for livestock products, but also depends entirely on the ways in which policy makers will or will not respond to such developments. Currently, large areas of agricultural grassland in Europe are protected through measures such as the Less Favoured Areas scheme (LFAs). Thus, the future of goose over-wintering sites may depend as much on future European rural development policy as on, for example, the direct effects of climate change. Most authors seem to agree that climate change will in practice have a much less important effect on agriculture in northwest Europe than socio-economic, technological and policy change (Rounsevell, et al., submitted). There is still an open question, however, about what will happen to the areas of land that are no longer used for agriculture. Further development in the cultivation of bioenergy crops (such as biofuels, short-rotation coppice or *Myscanthus*) seems plausible, but the 'abandonment' of agricultural land in some areas seems likely. These types of land use changes will have important implications for goose over-wintering areas.

#### **DEVELOPING AN 'INTEGRATED' APPROACH**

# European framework research

Every four years, the European Commission sets out a 'framework' of the priorities for research, technological development and demonstration activities to be commissioned during a particular time period. Framework 5 (1998 to 2002) included an area of work on 'Global Change, Climate and Biodiversity', with a sub-action on 'Ecosystem vulnerability'. The aim was to "develop the scientific, technological and socioeconomic basis and tools necessary for the study and understanding of changes in the environment". In 2002, a partnership of twelve organisations and Universities across Europe put together a successful bid for funding under Framework 5. The research team combined the requisite skills, experience, knowledge and long-term data needed to attempt a holistic flyway level study. The study was called: 'Fragility of arctic goose habitats: impacts of conservation, land use and climate change' (acronym *FRAGILE*).

# **Project drivers**

The development of the project was precipitated by five observations:

- 1. The effects of global climate change will be most acute at high latitudes.
- 2. The distribution and abundance of many tundra breeding geese has been increasing for 40 years.
- 3. Arctic tundra ecosystems can be functionally damaged if over-grazed by geese.
- 4. Severe alterations to tundra result in system switches i.e. from carbon sink to source.
- 5. Interactions between geese and agricultural interests in northwest Europe have increased as geese have exploited new agricultural areas during the wintering period.

These observations and the potential impacts arising from them, have been recognised (and studied) within individual fields of expertise for some time. But scientists, conservationists, competent agencies, and stakeholder groups recognised a large gap in our knowledge in terms of the *interactions* and *combined* effects of these factors at large spatial extents (flyway level). Developing strategies, legal instruments and management regimes to address potential impacts requires outputs that: (a) quantify the current ecosystem/flyway state, and then (b) allow a range of potential future states to be explored on the basis of different socio-economic and climate scenarios. The *FRAGILE* project was therefore designed to integrate the five driver elements (above) and answer questions within four main areas:

- 1. Goose populations: what have been the primary demographic parameters driving population changes?
- 2. <u>Tundra landscapes</u>: how are tundra habitats distributed in relation to landscape and climatic factors, and how are geese spatio-temporally distributed within and between available habitats?
- 3. **European land use:** how is European land use influenced by landscape, policy, socio-economic factors and climate?
- 4. Tundra ecosystems: how does climate and grazing by geese influence tundra ecosystem function?

These areas form the main themes of the *FRAGILE* project. In their own right, each will generate a range of extremely useful data, information and analyses. However, the central rationale of the project is to integrate the four elements (see below) to additionally provide:

- An understanding of the environmental and climatic drivers of observed changes in goose population parameters. This will allow an exploration of how the distribution and abundance of goose populations might change given a range of future socio-economic, land use and climate scenarios.
- An understanding of which tundra ecosystem processes are most vulnerable to the combined effects of goose grazing pressure and climatic warming, and to an ability to determine thresholds for ecosystem degradation.

Using the above framework, the overall project aim is therefore to provide a mechanistic and explorative basis for understanding the relationships between goose populations, habitats and land use. The three major contexts to this research framework are climate change, European socio-economic and agricultural policies, and international conservation instruments.

# Stakeholder engagement

The project will produce a range of outputs in the form of data, information, models, analyses, exploration tools, reports, scientific papers, etc. An explicit element of the *FRAGILE* approach has been to engage stakeholders and potential end-users of these outputs. A stakeholder group was established at the start of the project, and a workshop held. This served to inform the group of proposed methods and outputs, and provided an opportunity to discuss and input stakeholder perspectives. A post-project stakeholder workshop will also be convened.

#### Methods, data sources and integration

The project is divided into a series of discrete 'workpackages', representing different skill, knowledge and data groupings within the *FRAGILE* research team. **Figure 4** shows the data requirements, generic methods and analytical outputs of the five workpackages. The vast amount of data and information used within the workpackages was accessed from five generic sources:

- 1. <u>Monitoring data</u>: counts of birds and productivity assessments at key sites, largely provided through volunteer-based monitoring schemes and records from individual fieldworkers.
- 2. <u>Ringing and re-sighting data</u>: records of individually marked birds, again largely sustained by volunteer-based activities and records from key fieldworkers.
- 3. Remote sensing data: Landscape and climate data in the form of satellite images, and data from satellite tracking devices attached to migrating geese.
- 4. <u>Publicly accessible data</u>: Climate, land use and many other types of data available on the internet or on request from specific institutions.
- 5. Empirical field data: behavioural observations, experimental plots and habitat groundtruthing.

Figure 5 schematically represents the integration of outputs from the different work elements.

# How can outputs from flyway studies be utilised?

Outputs from integrated research of this nature have a variety of direct and indirect uses. Through proactive dissemination to appropriate agencies, FRAGILE data, information, models, simulation tools, and recommendations will be used to support policy and legislative instruments within the Svalbard-NW Europe flyway (and possibly beyond). The major relevant instruments are shown in Table 1. Most of these instruments were created in such a way as to directly respond to what was at the time, perceived to be the main environmental problem i.e. habitat loss. Whilst habitat loss and degradation remain major environmental issues, climate change may speed up these processes, render them irreversible in many areas, or create a new suite of issues not adequately addressed by the obligations and actions of established legislative instruments (Boere 2003). For example, UNEP/CMS (2002) identified that climate change will impact migratory species by (1) changing physiological responses, (2) altering the timing of life cycle events, (3) changing the physical location, extent and condition of breeding, staging and wintering areas, and (4) altering atmospheric and oceanic circulation thus impacting elements such as food resources. Whilst it would be impossible to alter current international conventions in the light of these new factors, it is vital that information on all climate change impacts are made available to competent agencies involved in their implementation. This is a major role of integrated projects such as FRAGILE and the exploratory tools they can produce. The ability to explore potential population and behavioural outcomes in response to a range of future scenarios, also provides an invaluable tool in formulating and improving local, national and flyway level goose management policies (Kruse et al. 2004).

In addition to outputs such as data, models, simulation tools, *etc.*, projects that attempt to analyse and integrate such a wide gamut of data also provide other indirect strategic benefits. For example, the *FRAGILE* project has highlighted the importance of financial support for volunteer based monitoring activities (often seen as poor cousin to 'hard science'). Long-term, repeated measure, large scale monitoring and ringing data are central pillars to flyway research, although our analyses have also identified a number of shortcomings in these data where improvements and modifications could be made. These will be fed back to relevant organisations and individuals and reported in later papers. The project has also provided useful lessons in relation to the actual *process* of attempting such a large integrated flyway research programme (considered in more detail below), and in identifying future research needs.

#### **DISCUSSION**

At the time of writing, the *FRAGILE* project still has a year left to run, and our results, data, models and other outputs will be published elsewhere. The aim of this paper is to provide a working example of: (1) how an integrated and flyway level project can be constructed (2) the types of data required, (3) the types of outputs that can be produced, and (4) how the outputs can be used for conservation and sustainable resource management. We also hope that lessons can be learnt from some of the problems encountered during the implementation of the research.

The varied nature and sheer volume of the data required are two major problems with undertaking an ecosystem level research programme. Much of the data is in 'raw' format (from field observations) and needs to be collated, managed, manipulated and interrogated. This raises a range of issues in terms of quality assessment and control, and where 'sampling' data are used, information about sampling effort is required. Where long-term species data are employed, there can be significant changes in the number and quality of observers within the temporal extent of the data, as well as changes in the spatial extent of the data. The analytical methods for analysing presence/absence data and changes in species/habitat distributions also need careful consideration and methodological development in relation to the types of data available to the study (Fielding & Bell 1997; Brito et al. 1999; Thuiller et al. 2003; Wisz 2004). Even the range and spatial scale of information from satelites has changed radically in the last ten years. At the opposite end of the scale, where field-based data are newly acquired, three years research funding may not be an adequate timescale for observation. It is also true that for research into some ecosystems, data at any spatial or temporal scale simply will not be available.

Using an enormous amount of varied environmental data from a range of sources, also requires a broad array of appropriate data management and analytical skills within the collaborating research groups. This and other factors, inevitably makes the costs of research at this scale a significant aspect of attempts to fund such work. It will therefore be important to learn and disseminate lessons from the *FRAGILE* project, as well as to develop rapid assessment techniques in parallel with more detailed research programmes (Boere 2003). One of the other major lessons is that true *integration* of outputs needs to be carefully considered. It is very easy to implement a study where different elements are being researched independently and are merely under the same project *title*, but quite a different matter to ensure that outputs and results (not just data) from one group are actually being utilised within the conceptual framework of the research in another collaborating group.

One of the most important features of the *FRAGILE* project has been the avoidance of references to making 'predictions'. A prediction implies a single discernable trajectory or end point for the processes being studied. For many elements of the project this would have been (at best) irrelevant, and at worst enormously misleading. Instead, the project is seeking to present species, habitat and system responses under a range of potential future scenarios of climatic, environmental and socio-economic change. Whilst in some quarters this tool based and explorative approach might be perceived as not producing 'concrete' results, it is in fact of far greater application to the intended stakeholder groups.

An explorative approach also recognises that potential changes in habitat-species associations under new climate change scenarios will present a number of difficult issues in relation to developing appropriate conservation and management strategies. At the present time, most strategies, conventions, action plans and management policies are fundamentally centred on 'current' and narrowly defined ecosystem assemblages. However, differential species' responses to climate change will almost certainly lead to structural and phenological realignment between species comprising an ecosystem, thus making it likely that some current definitions (e.g. those within the current EC Habitats Directive) will cease to exist (Visser *et al.* 1998; Turner 2000). This is also another reason why integrating field experimentation (e.g. the *FRAGILE* manipulations on Svalbard) is so important in evaluating combined climate change impacts on structure and function of systems, and empirically testing causal links suggested by analyses of numbers from monitoring *etc.* Far more research of this nature (i.e. exploring re-combination and structuring at an ecosystem level) is urgently needed.

#### **REFERENCES**

Abildtrup, J., Audsley, E., Fekete-Farkas, M., Giupponi, C., Gylling, M., Rosato, P., Rounsevell, M.D.A. Socio-economic scenario development for the assessment of climate change impacts on agricultural land use. Submitted to *Environmental Science and Policy*, March 2005.

Alcamo, J., Kok, K., Busch, G., Priess, J., Eickhout, B., Rounsevell, M., Rothman, D., Heistermann M. (in press). Searching for the future of land: scenarios from the local to global scale. Chapter 8, in (H. Geist and E. Lambin, eds.) the *LUCC Synthesis book*, Springer-Verlag.

Alisauskas, R.T. (2002). Arctic climate, spring nutrition, and recruitment in midcontinent lesser snow geese. *Journal Of Wildlife Management* 66 (1): 181-193.

Antoniades, D., Douglas, M.S.V. & Smol, J.P. (2003). Comparative physical and chemical limnology of two Canadian high arctic regions: Alert (Ellesmere Island, NU) and Mould Bay (Prince Patrick Island, NWT). *Archiv Fur Hydrobiologie* 158(4): 485-516.

Black, J.M. 1998. Movement of barnacle geese between colonies in Svalbard and the colonisation process. In Mehlum., F., Black, J.M., & Madsen, J. (eds.): Research on Arctic Geese. Proceedings of the Svalbard Goose Symposium, Oslo, Norway, 23-26 September 1997. *Norsk Polarinstitutt Skrifter* 200, 115-128.

Black, J. M., Deerenberg, C. and Owen, M., 1991. Foraging behaviour and site selection of barnacle geese <u>Branta leucopsis</u> in a traditional and newly colonised spring staging habitat. Ardea 79, 349-358.

Boere, G.C. 2003. Global Activities on the conservation, management and sustainable use of migratory waterbirds: an integrated flyway/ecosystem approach. *Wader Study Group Bull.* 100: 96-101.

Botkin, D. 1990. Discordant harmonies. Oxford University Press, New York, New York, USA.

Brito, J.C., Crespo, E.G. & Paulo, O.S. (1999). Modelling wildlife distributions: logistic multiple regression vs overlap analysis. Ecography 22: 251-260.

Brooks, P.D., McKnight, D. & Elder, K. (2005). Carbon limitation of soil respiration under winter snowpacks: potential feedbacks between growing season and winter carbon fluxes. *Global Change Biology* 11(2): 231-238.

Carpenter, S.R. & Turner, M.G. (2000). Hares and tortoises: Interactions of fast and slow variables in ecosystems. *Ecosystems* 3(6): 495-497.

Caro, T., Engilis, A., Fitzherbert, E. & Gardner, T. (2004). Preliminary assessment of the flagship species concept at a small scale. *Animal Conservation* 7(1): 63-70.

Chapin, F.S., Peterson, G., Berkes, F., Callaghan, T.V., Angelstam, P., Apps, M., Beier, C., Bergeron, Y., Crepin, A.S., Danell, K., Elmqvist, T., Folke, C., Forbes, B., Fresco, N., Juday, G., Niemela, J., Shvidenko, A. & Whiteman, G. (2004). Resilience and vulnerability of northern regions to social and environmental change. *AMBIO* 33(6): 344-349.

Choudhury, S., Black, J.M. & Owen, M. (1996) Body size, fitness and compatibility in barnacle geese *Branta leucopsis*. *IBIS* 138(4): 700-709.

Clausen, M. (1996) Variability of global biome patterns as a function of initial and boundary conditions in a climate model. *Climate Dynamics* 12: 371–379.

Commission Of The European Communities (2003). The agricultural situation in the European Union 2002 Report. Report in conjunction with the General Report on the Activities of the European Union, 2002. Brussels and Luxembourg.

Cooch, E.G., Lank, D.B., Rockwell, R.F. & Cooke, F. (1991). Long-term decline in body size in a snow goose population - evidence of environmental degradation. *Journal Of Animal Ecology* 60(2): 483-496.

Cope, D.R., Pettifor, R.A., Griffin, L.R. & Rowcliffe, J.M. (2003) Integrating farming and wildlife conservation: the Barnacle Goose Management Scheme. *Biological Conservation* 110(1): 113-122.

Daugbjerg, C. (2003). Policy feedback and paradigm shift in EU agricultural policy: the effects of the MacSharry reform on future reform. *Journal Of European Public Policy* 10(3): 421-437.

Denelzen, M.G.J. & Rotmans, J. (1993). Modeling climate related feedback processes. *Journal Of Environmental Science And Health* 28(9): 2095-2151.

Denny, M.J.H., Clausen, P., Percival, S.M, Anderson, G.Q.A., Koffijberg, K. & Robinson, J.A. (2004). 2004 Light-bellied Brent Goose *Branta bernicla hrota* (East Atlantic population) in Svalbard, Greenland, Franz Josef Land, Norway, Denmark, the Netherlands and Britain 1960/61 - 2000/01. Waterbird Review Series, The Wildfowl & Wetlands Trust/Joint Nature Conservation Committee, Slimbridge.

Epstein, H.E., Beringer, J., Gould, W.A., Lloyd, A.H., Thompson, C.D., Chapin, F.S., Michaelson, G.J., Ping, C.L., Rupp, T.S. & Walker, D.A. (2004). The nature of spatial transitions in the Arctic. *Journal Of Biogeography* 31(12): 1917-1933.

Fox, A.D., Madsen, J., Boyd, H., Kuijken, E., Norriss, D.W., Tombre, I.M. & Stroud, D.A. (2005) Effects of agricultural change on abundance, fitness components and distribution of two Arctic-nesting goose populations. *Global Change Biology* (in press).

Fahnestock, J.T., Jones, M.H. & Welker, J.M. (1999) Wintertime CO2 efflux from arctic soils: Implications for annual carbon budgets. *Global Biogeochemical Cycles* 13(3): 775-779.

van Eerden, M.R., Zijlstra, M., van Roomen, M. & Timmerman, A. (1996). The response of Anatidae to changes in agricultural practice: long-term shifts in the carrying capacity of wintering waterfowl. *Gibier Faune Sauvage* 13: 681-706.

Ewert, F., Rounsevell, M.D.A., Reginster, I., Metzger, M. and Leemans, R. (in press). Future scenarios of European agricultural land use. I: Estimating changes in crop productivity. *Agriculture, Ecosystems and Environment*.

Fielding, A.H. & Bell, J.F. (1997) A review of methods for the assessment of prediction errors in conservation presence/absence models. *Environmental Conservation* 24: 38-49.

Forbes, B.C., Ebersole, J.J., Strandberg, B. (2001) Anthropogenic disturbance and patch dynamics in circumpolar arctic ecosystems. *Conservation Biology* 15(4): 954-969.

Francis, C.M., Richards, M.H., Cooke, F. & Rockwell, R.F. (1992) Long-term changes in survival rates of lesser snow geese. *Ecology* 73(4): 1346-1362.

- Frederiksen, M., Hearn, R.D., Mitchell, C., Sigfusson, A., Swann, R.L. & Fox, A.D. (2004). The dynamics of hunted lcelandic goose populations: a reassessment of the evidence. *Journal Of Applied Ecology* 41(2): 315-334.
- Gilmanov, T.G. & Oechel, W.C. (1995). New estimates of organic matter reserves and net primary productivity of the North American tundra ecosystems. *Journal Of Biogeography* 22(4-5): 723-741.
- Graneli, W., Bertilsson, S. & Philibert, A. (2004). Phosphorus limitation of bacterial growth in high Arctic lakes and ponds. *Aquatic Sciences* 66(4): 430-439.
- Gullestad, N., Owen, M. and Nugent, M. J., 1984. Numbers and distribution of Barnacle Geese <u>Branta leucopsis</u> on Norwegian staging islands and the importance of the staging area to the Svalbard population. Nor. Polarinst. Skr. 181, 57-65
- Hartig, J.H., Zarull, M.A. & Law, N.L. (1998) An ecosystem approach to Great Lakes management: Practical steps. *Journal Of Great Lakes Research* 24 (3): 739-750.
- Hoffman, S.W., Smith, J.P. & Meehan, T.D. (2002). Breeding grounds, winter ranges, and migratory routes of raptors in the Mountain West. *Journal Of Raptor Research* 36(2): 97-110.
- Hotker, H., Lebedeva, E., Tomkovich, P.S., Gromadzka, J., Davidson, N.C., Evans, J., Stroud, D.A., West, R.B. & Woodburn, G. (2002). Migration and international conservation of waders: Research and conservation on North Asian and European flyways. *Geographical Journal* 168 (3): 273-273.
- Huang, S., Pollack H.N. & Shen, P.Y. (2000). Temperature trends over the past five centuries reconstructed from borehole temperatures. *Nature* 403: 756-758.
- IPCC (2001). IPCC Third Assessment Report: Climate Change 2001. IPCC, Geneva, Switzerland. pp 184
- Jano, A.P., Jefferies, R.L. & Rockwell, R.F. (1998). The detection of vegetational change by multitemporal analysis of LANDSAT data: the effects of goose foraging. *Journal Of Ecology* 86(1): 93-99.
- Jones, P.D. & Mann, M.E. (2004). Climate over the past millennia. *Reviews of Geophysics* 42: RG2002, doi:10.1029/2003RG000143.
- Jones, P.D., Briffa, K.R., Barnett, T.P. & Tett, S.F.B. (1998). High-resolution paleoclimatic records for the last millennium: interpretation, integration and comparison with General Circulation Model control-run temperatures. *The Holocene* 8: 455-471.
- Klaassen, M., Madsen, J., Bauer, S. & Tombre, I. (in press). Behavioural and fitness consequences of disturbance for geese along their spring flyway. Journal of Applied Ecology.
- Kruse, J.A., White, R.G., Epstein, H.E., Archie, B., Berman, M., Braund, S.R., Chapin, F.S., Charlie, J., Daniel, C.J., Eamer, J., Flanders, N., Griffith, B., Haley, S., Huskey, L., Joseph, B., Klein, D.R., Kofinas, G.P., Martin, S.M., Murphy, S.M., Nebesky, W., Nicolson, C., Russell, D.E., Tetlichi, J., Tussing, A., Walker, M.D. & Young, O.R. (2004). Modelling sustainability of arctic communities: An interdisciplinary collaboration of researchers and local knowledge holders. *Ecosystems* 7(8): 815-828.
- Madsen, J. (1991). Status and trends of goose populations in the Western Palearctic in the 1980s. ARDEA 79(2): 113-122.
- Madsen, J., Bregnballe, T. & Hastrup, A. (1992). Impact of the Arctic Fox *Alopex lagopus* on nesting success of geese in southeast Svalbard, 1989. *Polar Research* 11(2): 35-39.
- Madsen, J., Bregnballe, T. & Mehlum, F. (1989). Study of the Breeding Ecology and Behaviour of the Svalbard Population of Light-Bellied Brent Goose (*Branta bernicla hrota*). *Polar Research* 7: 1-21.
- Madsen, J., Frederiksen, M. & Ganter, B. (2002). Trends in annual and seasonal survival of Pink-footed Geese *Anser brachyrhynchus*. *IBIS* 144(2): 218-226.
- Madsen, J., Reed, A. & A. Andreev (1996): Status and trends of geese (*Anser* sp., *Branta* sp.) in the world: Review, updating and evaluation. Gibier Faune Sauvage, Game Wildlife 13:337-353.
- Madsen, J., Cracknell, G. & Fox, A.D. (1999) Goose Populations of the Western Palearctic. A review of status and distribution. Wetlands International Publ. 48, Wetlands International, Wageningen, The Netherlands. National Environmental Research Institute, Rønde, Denmark.
- Malcolm, S.A. & ReVelle, C. (2002). Rebuilding migratory flyways using directed conditional covering. *Environmental Modelling and Assessment* 7(2): 129-138.
- Matthews, A. (1996). The disappearing budget constraint on EU agricultural policy. Food Policy 21(6): 497-508.
- McGuire, A.D., Wirth, C., Apps. M., Beringer, J., Clein, J., Epstein, H., Kicklighter, D.W., Bhatti, J., Chapin, F.S., de Groot, B., Efremov, D., Eugster, W., Fukuda, M., Gower, T., Hinzman, L., Huntley, B., Jia, G.J., Kasischke, E., Melillo, J., Romanovsky, V., Shvidenko, A., Vaganov, E. & Walker, D. (2002). Environmental variation, vegetation distribution, carbon dynamics and water/energy exchange at high latitudes. *Journal Of Vegetation Science* 13(3): 301-314.
- Mitchell, C., Black, J.M. and Evans, M. 1998. Breeding success of cliff-nesting and island-nesting barnacle geese in Svalbard. In Mehlum., F., Black, J.M., & Madsen, J. (eds.): Research on Arctic Geese. Proceedings of the Svalbard Goose Symposium, Oslo, Norway, 23-26 September 1997. *Norsk Polarinstitutt Skrifter* 200, 141-146
- O'Connell, M.J., & Yallop M.L. (2002). Research needs in relation to the conservation of biodiversity in the UK. *Biological Conservation* 103: 115-123.

O'Connell, M.J. (2003). Detecting, measuring and reversing changes to wetlands. *Wetland Ecology and Management* 11(6): 397-401.

Odum, E. P. 1953. Fundamentals of ecology. W. B. Saunders, Philadelphia, Pennsylvania, USA.

O'Neill, R.V. (2001)Is it time to bury the ecosystem concept? (with full military honors, of course!). *Ecology* 82 (12) 3275–3284.

Otis, D.L. (2004). Mallard harvest distributions in the Atlantic and Mississippi flyways during periods of restrictive and liberal hunting regulations. *Journal Of Wildlife Management* 68 (2): 351-359.

Patterson, I.J. (1991) Conflict between geese and agriculture - does goose grazing cause damage to crops? Ardea 79 (2): 178-186.

Patterson, L.A. (1997). Agricultural policy reform in the European community: A three-level game analysis. *International Organization* 51(1): 135-165.

Pettifor, R.A., Black, J.M., Owen, M., Rowcliffe, J.M. & Patterson, D. 1998. Growth of the Svalbard barnacle goose Branta leucopsis winter population 1958-1996: An initial review of temporal demographic changes. In Mehlum., F., Black, J.M., & Madsen, J. (eds.): Research on Arctic Geese. Proceedings of the Svalbard Goose Symposium, Oslo, Norway, 23-26 September 1997. *Norsk Polarinstitutt Skrifter* 200, 147-164.

Prop, J. & Black, J. M., 1998. Food intake, body reserves and reproductive success of barnacle geese <u>Branta leucopsis</u> staging in different habitats. Nor. Polarinst. Skr. 200, 175-193.

Prop, J., Black, J.M. & Shimmings, P. (2003). Travel schedules to the high arctic: barnacle geese trade-off the timing of migration with accumulation of fat deposits. *OIKOS* 103(2): 403-414.

Prop, J., Black, J. M., Shimmings, P. and Owen, M., 1998. Expansion of the spring staging area of Barnacle Geese in relation to food limitation. Biol. Conserv. 86, 339-346.

Pettifor, R.A., Caldow, R.W.G., Rowcliffe, J.M., Goss-Custard, J.D., Black, J.M., Hodder, K.H., Houston, A.I., Lang, A. & Webb, J. (2000). Spatially explicit, individual-based, behavioural models of the annual cycle of two migratory goose populations. *Journal Of Applied Ecology* 37: 103-135.

Rounsevell, M.D.A. Ewert, F. Reginster, I., Leemans, R. and Carter, T.R. (in press). Future scenarios of European agricultural land use. II: projecting changes in cropland and grassland. *Agriculture, Ecosystems and Environment*.

Rounsevell, M.D.A, Reginster, I., Araújo, M.B., Carter, T.R., Dendoncker, N., Ewert, F., House, J.I., Kankaanpää, S., Leemans, R., Metzger, M.J., Schmit, C., Smith, P. and Tuck, G. A coherent set of future land use change scenarios for Europe. Submitted to *Agriculture, Ecosystems and Environment*, February 2005.

Shimmings, P. 1998. Hvitkinngås ved rasteplasser langs norskekysten - forandringer i områdebruk medfører konflikt med jordbruksinteresser. *Vår Fuglefauna* (in Norwegian) 21: 11-15.

Shimmings, P. 2003. Spring staging by Barnacle geese Branta leucopsis, and the effects of a management plan in the Herøy district in Nordland, Norway. Report to Directorate for Nature Management.

Schmutz, J.A., Rockwell, R.F. & Petersen, M.R. 1997: Relative effects of survival and reproduction on the population dynamics of emperor geese. J. Wildl.Manage. 61, 191-201.

Scott, D.A. & Rose, P.M. 1996. *Atlas of Anatidae Populations in Africa and Western Eurasia*. Wetlands International Publication No.41, Wageningen, The Netherlands. 336pp.

Therkildsen, O.R. & Madsen, J. (2000). Energetics of feeding on winter wheat versus pasture grasses: a window of opportunity for winter range expansion in the pink-footed goose *Anser brachyrhynchus*. *Wildlife Biology* 6(2): 65-74.

Thuiller, W., Araujo, M.B. & Lavorel, S. (2003) Generalised models versus classification tree analysis: predicting spatial distributions of plant species at different scales. Journal of Vegetation Science 14: 669-680.

Tombre, I. M., Black, J.M. & Loonen, M.J.J.E. (1998). Critical components in the dynamics of a barnacle goose colony: a sensitivity analysis. *Norsk Polarinst. Skrifter* 200: 81-89.

Tombre, I.M, Madsen, J., Tømmervik, H., Eythórsson, E. 2004. Vårrastende kortnebbgjess i Vesterålen. Konflikter med landbruket, årsaker og konsekvenser. NINA Report: NINA Fagrapport 77, 25 pp. Norsk institutt for naturforskning. ISBN 82-426-1449-0.

Trinder, M. Marcus Rowcliffe<sup>1</sup>, Richard Pettifor<sup>1</sup>, Eileen Rees<sup>2</sup> & Larry Griffin<sup>2</sup>.Information paper: Status and population viability of Svalbard barnacle geese

UNEP/CMS 2002. Biodiversity in Motion. Migratory Species and their Value to Sustainable Development. A CMS/Secretariat contribution to the World Summit on Sustainable Development, 26 August- 4 September 2002, South Africa. http://www.wcmc.org.uk/cms/cop7/list\_of\_docs/WSSDmotion.html

Visser, M.E., A.J. van Noordwijk, J.M. Tinbergen & C.M. Lessells. 1998. Warmer springs lead to mistimed reproduction in great tits (*Parus major*). *Proceedings Royal Society of London Series B* 265: 1867-1870.

Waelbroeck, C., Monfray, P., Oechel, W.C., Hastings, S. & Vourlitis, G. (1997). The impact of permafrost thawing on the carbon dynamics of tundra. *Geophysical Research Letters* 24(3): 229-232.

Wang, H.L. (2004) Ecosystem management and its application to large marine ecosystems: Science, law, and politics. *Ocean Development And International Law* 35 (1): 41-74.

Weaver, A.J. & Green, C. (1998). Global climate change: Lessons from the past - policy for the future. *Ocean and Coastal Management* 39(1-2): 73-86.

Wetlands International (2002) *Waterbird Population Estimates – Third Edition. Wetlands International Global Series No.* 12, Wageningen, The Netherlands.

Wisz, M.S. (2004). *Modelling Potential Distributions of Sub-Saharan Birds: Techniques and Applications for Conservation and Macroecology*. Unpublished PhD Thesis. University of Cambridge.

Zockler, C. (1998) Patterns in Biodiversity in Arctic Birds. World Conservation Monitoring Centre Bulletin 3.

**Table 1.** Key legislative instruments where *FRAGILE* outputs can be used.

Legislative instrument	Relevant articles	Relevant actions
Council directive on the conservation of wild birds	Articles 2, 3.1, 3.2, 4.1b, 4.1c, 4.1d, 4.2, 4.3, 4.4, 7.4, 10.1, 10.2, 12.	Deterioration of habitats within and outside SPAs; protection of habitats for migratory species; information needed to ensure sustainable use of quarry species; encouraging research on bird population dynamics; national reporting.
Council directive on the conservation of natural habitats and of wild fauna and flora	Articles 2.1, 2.2, 2.3, 3, 4, 6.1,6.2, 10, 11, 12.1d, 17, 18.1, 18.2.	Protection of goose wintering areas; research needs for protecting habitats; inventory of important sites; development of management plans; prevention of deterioration of breeding habitats; national reporting.
Framework Convention on Climate Change	Articles 5a-b, 6, 9, 12 Decision 5/CP.1 Recommendation 9/CP.3 Kyoto Protocol.	Methodologies and tools to evaluate climate change impacts and adaptation; transference of scientific knowledge; quantification of C and N fluxes; assessment of ecosystems as a carbon sources/sinks.
The Convention on Wetlands of International Importance Especially as Waterfowl Habitat	Article 3.2, 4.4. Operational objectives 2.5, 2.7, 3.1, 3.2, 5, 6.	Prevention of ecological change of wetlands, encourage research and data exchange, environmental impact assessment; management including local people; develop education and public awareness of wetland habitats and issues.
Convention on Biological Diversity	Article 7a-d, 12a-c, 13a-b, 17.1, 17.2, 25.	Identification of processes and categories of human activities likely to have adverse effects on habitats and species; encourage research and training; raise public awareness; exchange of scientific and technological information; national reporting.
Convention on Migratory Species	Article 2.3a, 3.4a, 5.5b-f.	Promotion of research into migratory species; conservation of habitats for migratory species; develop management plans; research ecology and population dynamics of migratory species; exchange information; maintain networks of suitable sites; AEWA action plan.
Convention on the Conservation of European Wildlife and Natural Habitats	Articles 2, 4.3, 4.4, 5, 10.1, 11b, 14, SC recommandation 3/84.	Maintenance of tundra habitats and species; establishment of peatland inventories. Norway has agreed to include Svalbard under this convention (except with reference to Arctic Fox).
European Landscape Convention	Articles 5, 6a-c, 7, 8, 9.	Promotion of landscape protection; information on landscapes and transformation threats; raising public awareness; trans-frontier cooperation.
Pan-European Biological and Landscape Diversity Strategy	Action themes 1.1, 1.4, 3.1, 3.2, 4.1, 7.1, 7.2, 7.5	European ecological network sites in goose wintering areas; Action 7.5 focuses on regions with emphasis on tundra in northern Europe.
Council directive on reporting	Transfer of information from member states to EC	Results will be submitted for national reporting under Birds/Habitats Directives, FCCC, CBD, CMS, Berne, Ramsar.

Figure 1. Information needs and analytical outcomes of flyway level integrated research approach.

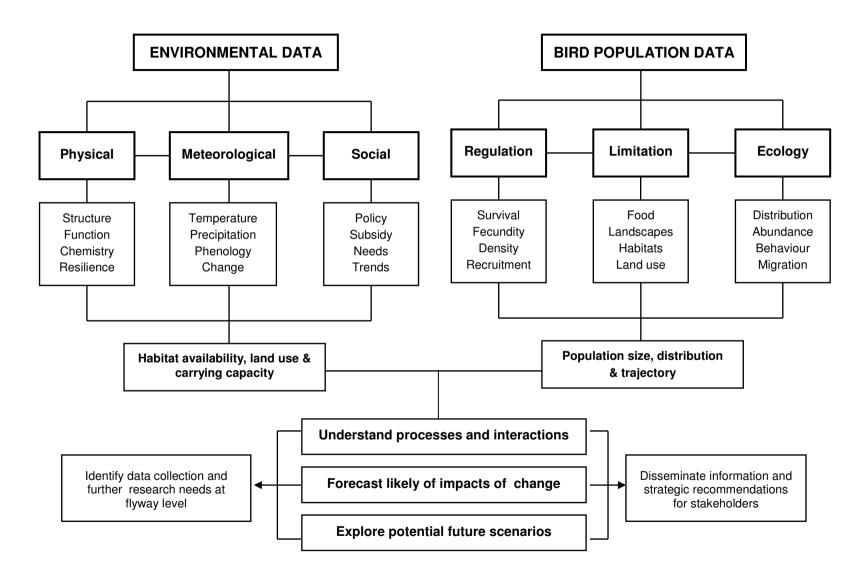


Figure 2. Principal breeding, migration and wintering areas of Svalbard Barnacle Goose (red) and Pink-footed Goose (blue).

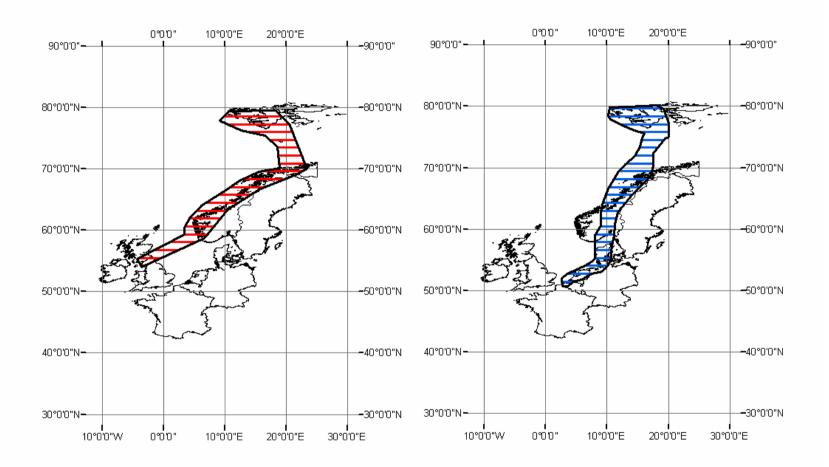


Figure 3a. Svalbard Barnacle Goose (log<sub>e</sub>) population size 1957 to 2004.

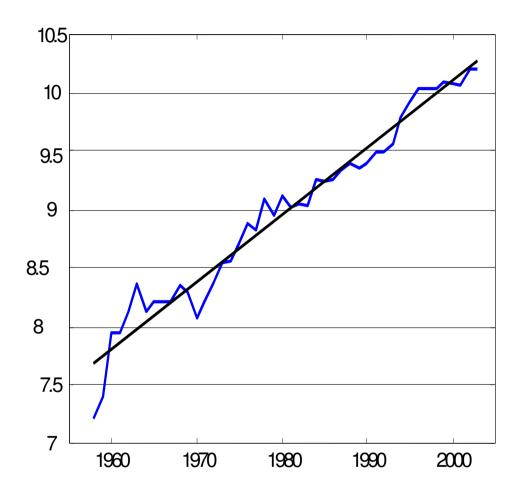


Figure 3b. Svalbard Pink-footed Goose (log<sub>e</sub>) population size 1965 to 2003.

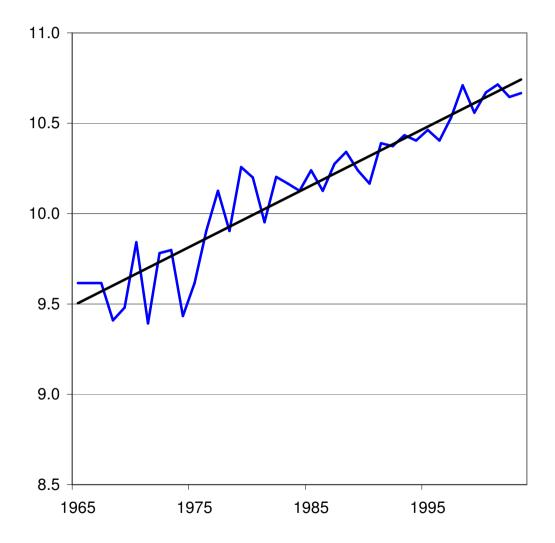
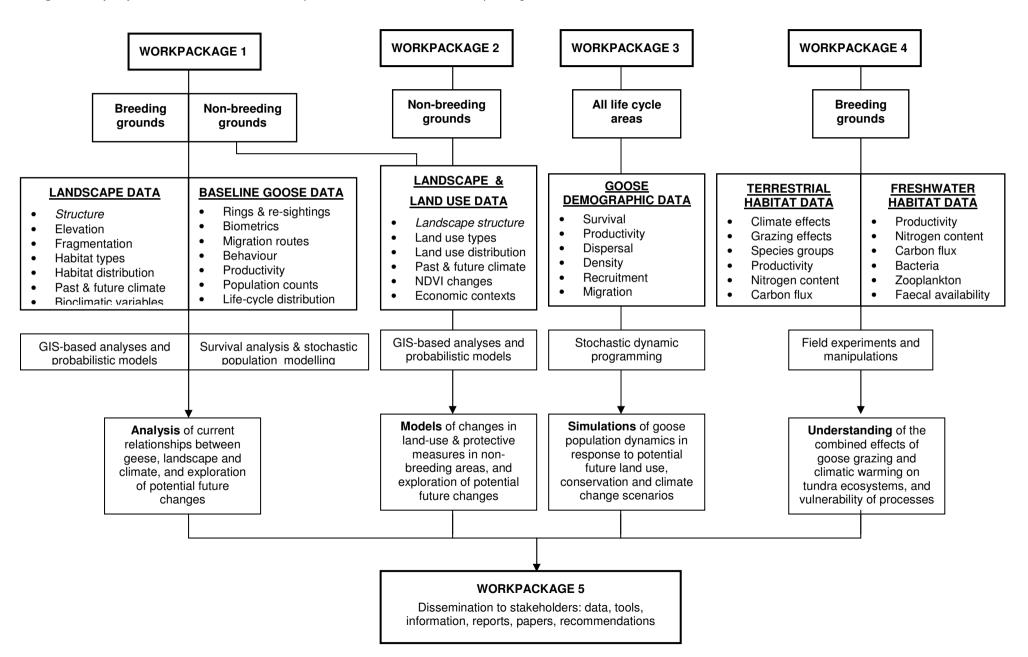


Figure 4. Flyway area, data, methods and outputs of the five FRAGILE workpackages.



**Figure 5.** Integration of the five *FRAGILE* workpackages (WP).

